## **Garden Terrace - Town Homes**

### La Crosse, Wisconsin

SEAL

Ö

A002	ABBREV
A005	CODE CO PLANS &
A100	FLOOR F
A101	ROOF PL
A300	ENLARG
A301	ENLARG
A302	ENLARG
A310	ENLARG SECTION
A400	ELEVATI
A405	WINDOW
A500	BUILDIN
A502	WALL SE
A520	DETAILS
A600	WALL TY



SITE

RG ANDERSON ALO STREET

PLAN 'BOLS & FVIATIONS CONFORMANCE & DATA PLANS PLAN RGED UNIT PLANS GED UNIT PLANS GED UNIT PLANS GED STAIR PLANS & IONS W TYPES ING SECTION SECTIONS

> S YPES

UNIT MATRIX						
TYPE	AREA	BEDROOMS	DEN	BATHROOMS	QUANTITY	
А	1436 SF	3	1	2	1	
В	1231 SF	3	0	2	4	
С	1436 SF	3	1	2	1	
* 6 PARKING SPACES = 1 FOR EACH UNIT TO			TOTAL 3BR UNI	TS	4	
			TOTAL 3BR + D	EN UNITS	2	
			TOTAL UNITS		6	



# **T101**

TITLE SHEET

%Ŭ DRAWN BY Author CHECKED BY Checker

DESCRIPTION **REVISION FOR:** 

NO. DESCRIPTION

ISSUED FOR:

R

7

Issue Date

DATE

PROJECT NUMBER

St James Street La Crosse, WI 54602 642 W North Avenue Milwaukee, Wi 53212

Impact Seven

Garden Terrace -Town Homes

Owner

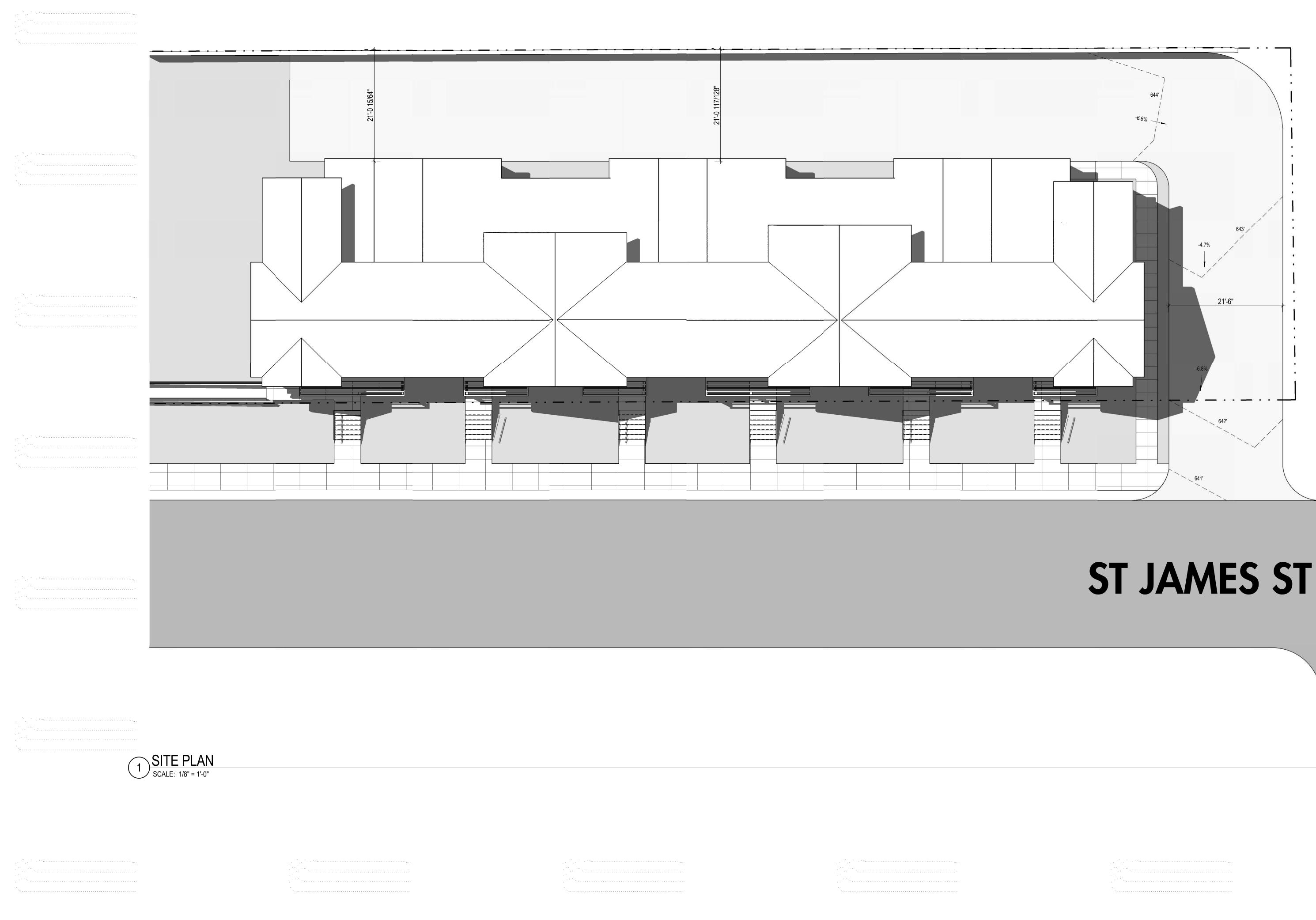
berg

MILWAUKEE | MADISON | TUSCON | CHICAGO

derson

ARCHITECTS

162624






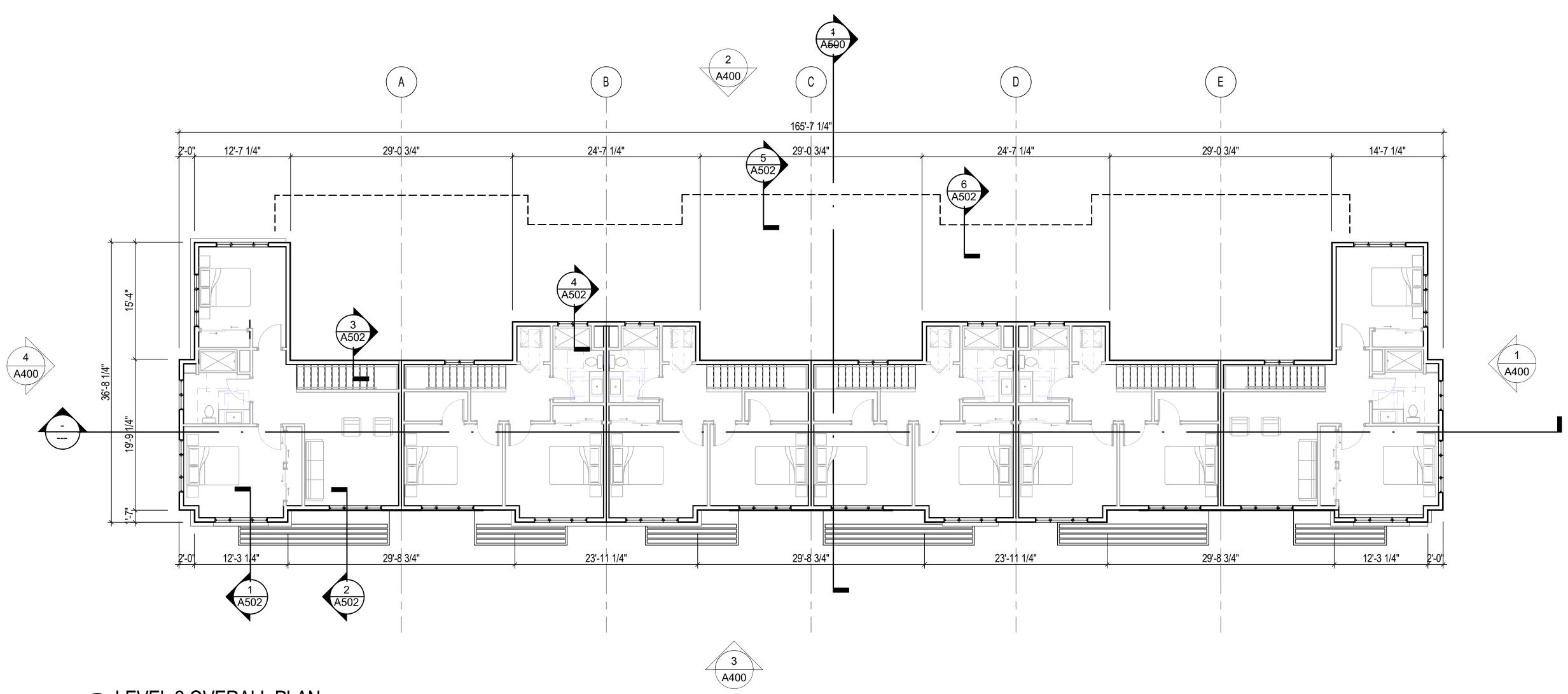


	······

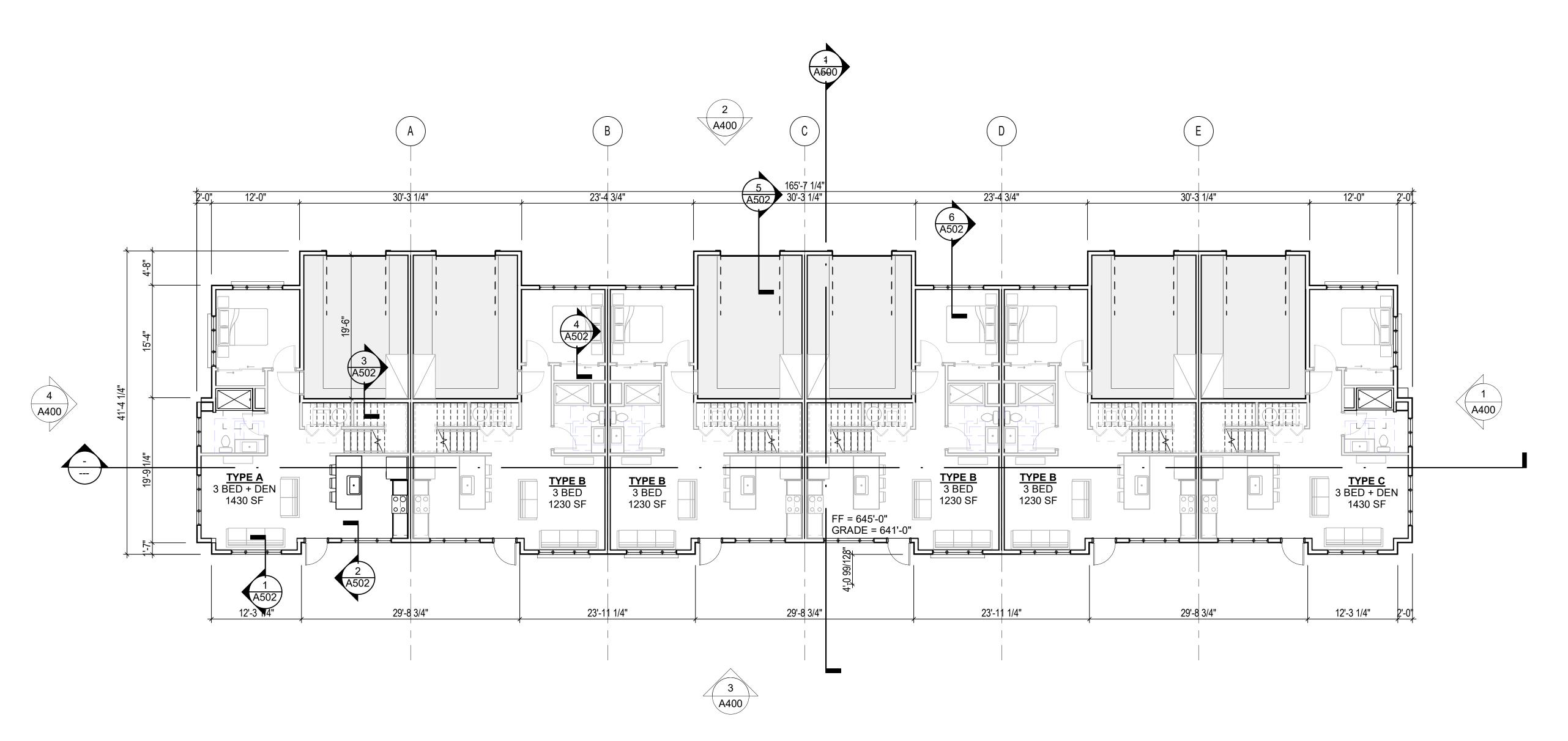


 $\bigcirc$ 





2 LEVEL 2 OVERALL PLAN SCALE: 1/8" = 1'-0"



1 LEVEL 1 OVERALL PLAN SCALE: 1/8" = 1'-0"







MILWAUKEE | MADISON | TUSCON | CHICAGO

Garden Terrace -Town Homes St James Street La Crosse, WI 54602 Owner Impact Seven 642 W North Avenue Milwaukee, Wi 53212

PROJECT NUMBER

162624

ISSUED FOR: DESCRIPTION

Issue Date

**REVISION FOR:** NO. DESCRIPTION DATE

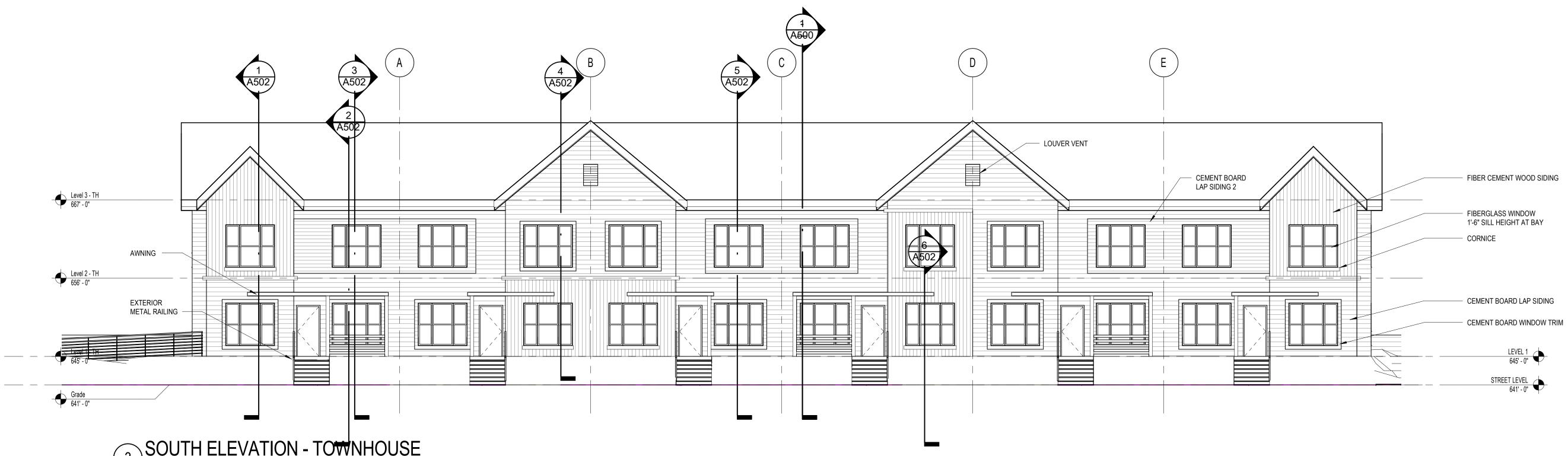
DRAWN BY CHECKED BY

Author Checker

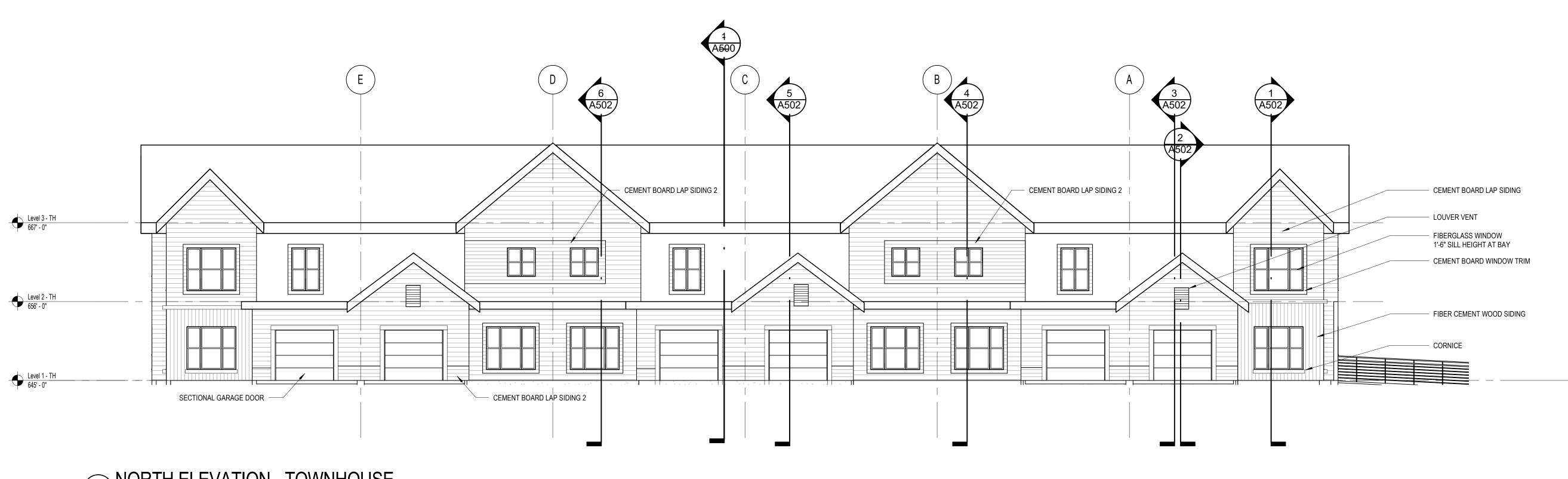
FLOOR PLANS

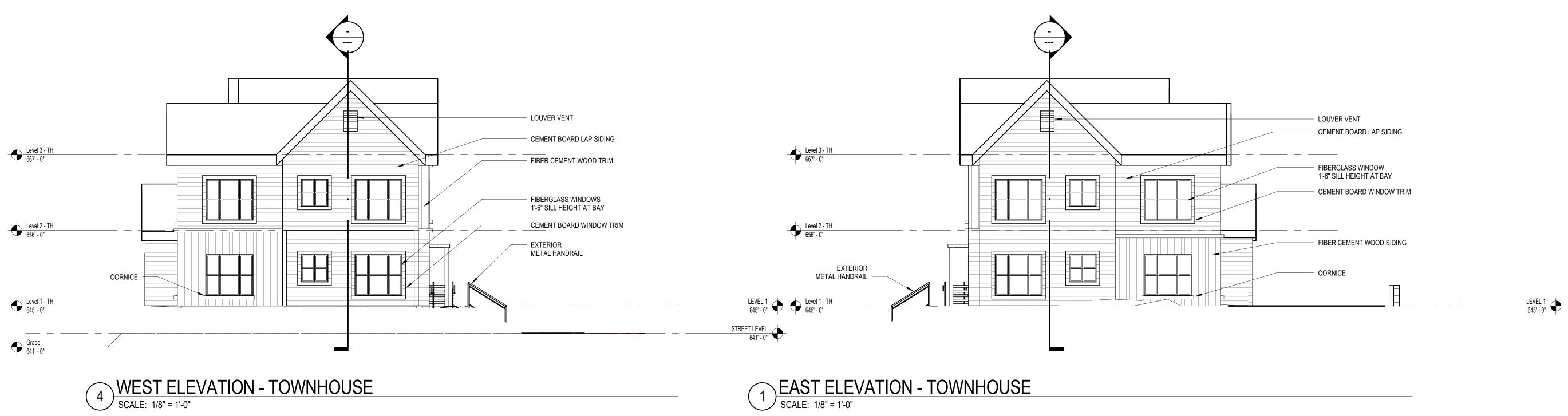














MILWAUKEE | MADISON | TUSCON | CHICAGO

Garden Terrace -Town Homes St James Street La Crosse, WI 54602 Owner Impact Seven 642 W North Avenue Milwaukee, Wi 53212

162624

ISSUED FOR: DESCRIPTION

LEVEL 1 645' - 0"

PROJECT NUMBER

Issue Date

**REVISION FOR:** NO. DESCRIPTION DATE

DRAWN BY CHECKED BY

Author Checker

ELEVATIONS



n an		•••••	 	 	
11 <sup>11</sup> 11111111	·		 	 	'
a <sup>na ta</sup> na a			 	 	

••• • •		
••		
•		20'-2 237/256"
	1 BUILDING S SCALE: 1/8" = 1'-0"	ECTION
•		
•		
••		
•		
••		

······			
	4' <u>+0 99/128</u> " PROPERTY LINE	Level 3 - TH 667' - 0"	
	UNIT B 104	Level 1 - TH 645' - 0"	LEVEL 1 645' - 0"
			STREET LEVEL 641' - 0"
······			



n an		•••••	 	 	
11 <sup>11</sup> 11111111	·		 	 	'
a <sup>na ta</sup> na a			 	 	

•• • •		
•• • •		
		20'-2 237/256"
	1 BUILDING SECTIO SCALE: 1/8" = 1'-0"	Ν
•• • •		
· · · · · · · · · · · · · · · · · · ·		
· · · · · · · · · · · · · · · · · · ·		
•• •		

······			
	4' <u>+0 99/128</u> " PROPERTY LINE	Level 3 - TH 667' - 0"	
	UNIT B 104	Level 1 - TH 645' - 0"	LEVEL 1 645' - 0"
			STREET LEVEL 641' - 0"
······			



n an		•••••	 	 · · · · · · · · · · · · · · · · · · ·
11 <sup>11</sup> 11111111	·		 	 
a <sup>na ta</sup> na a			 	 

•••• ••• •••		
••••		20'-2 237/256"
	1 BUILDING S SCALE: 1/8" = 1'-0"	ECTION
•••		
•••		
•••• ••• •••		
•••		
•••• •••		

·······			
	4'-0 99/128" PROPERTY LINE	Level 2 - TH 656' - 0"	
		Level 1 - TH 645' - 0"	LEVEL 1 645' - 0" STREET LEVEL 641' - 0"
······			
······			
······································			

