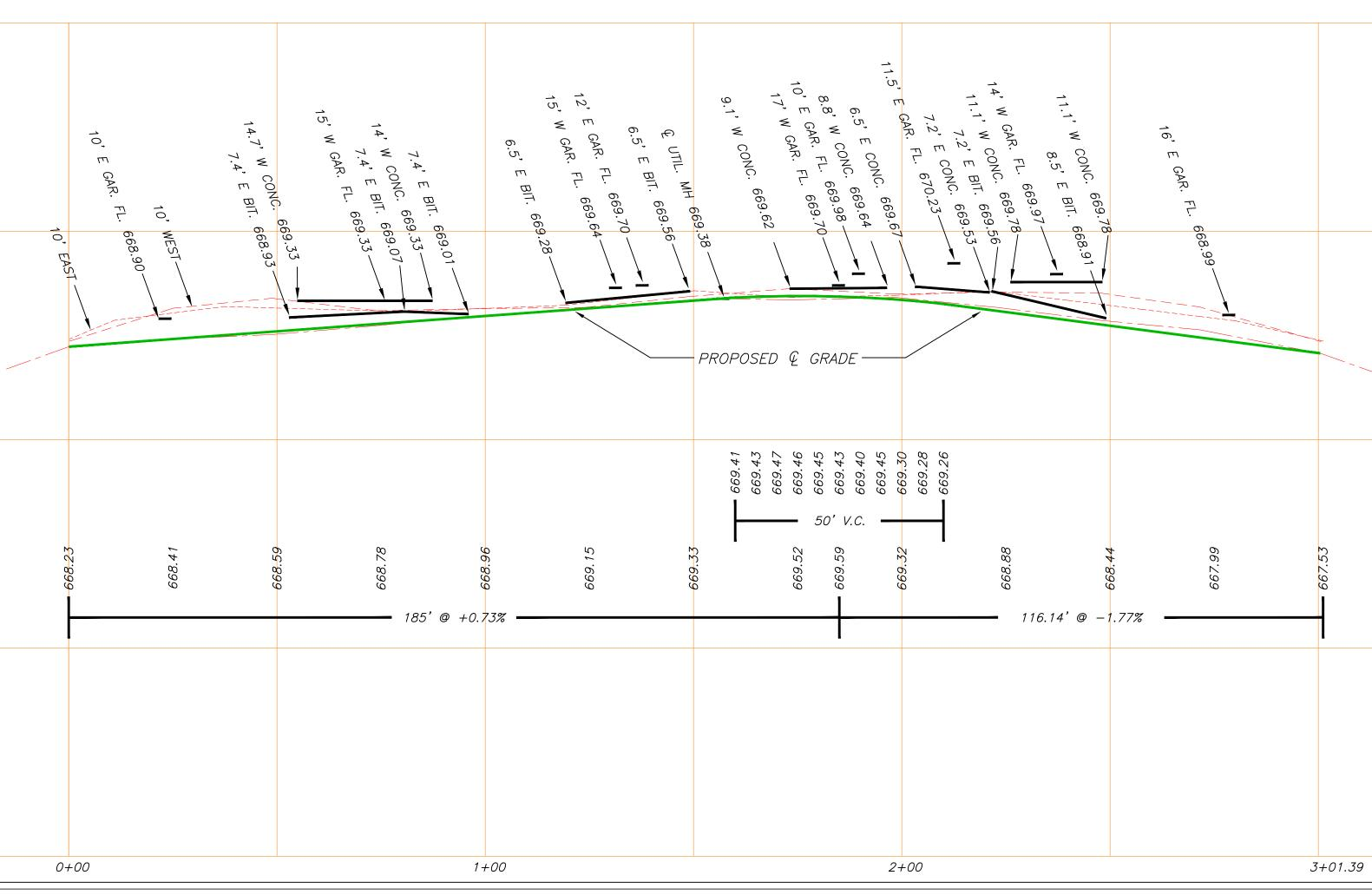
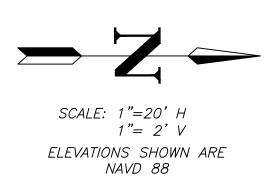



<u>NOTE</u> CONTRACTOR IS TO VERIFY LOCATION OF ALL UTILITIES PRIOR TO ANY CONSTRUCTION

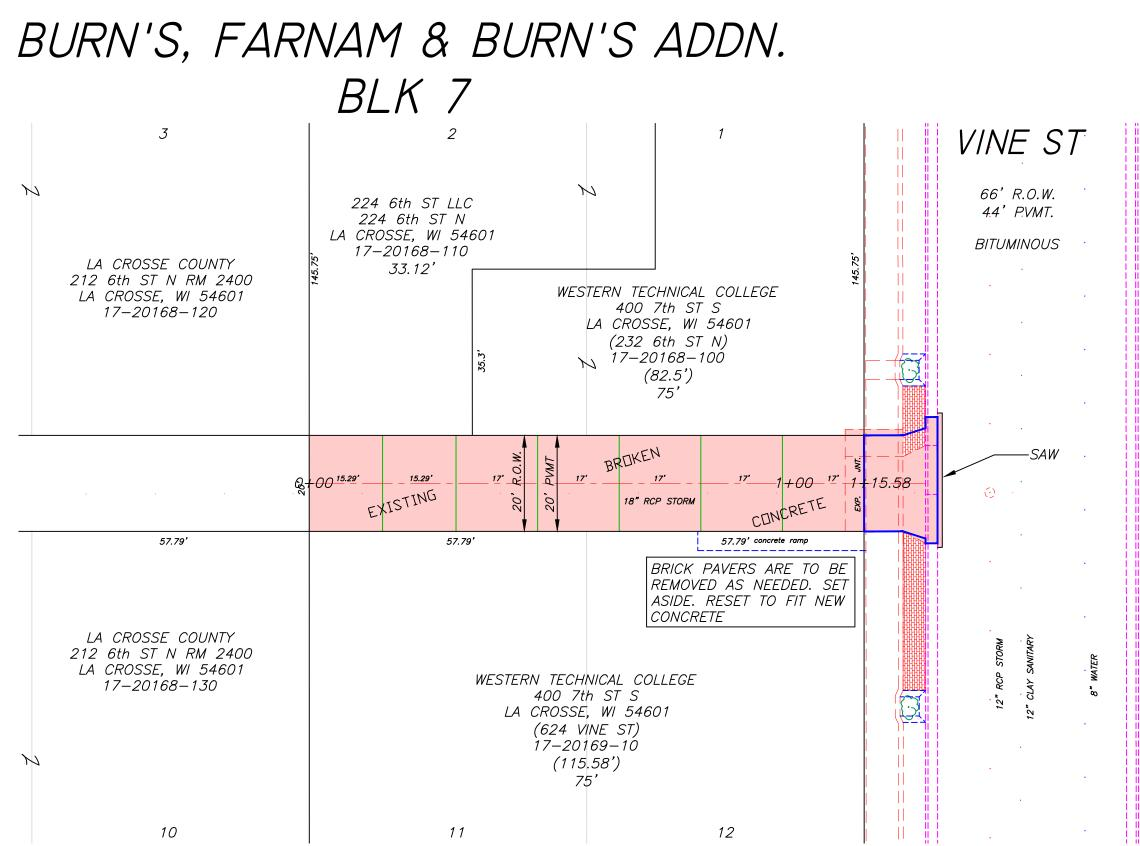






<u>QUANTITIES</u>
570 SQ. YD. 6" CONCRETE ALLEY PAVEMENT 614 SQ. FT. 7" CONCRETE ALLEY APPROACH 92 SQ. FT. 6" CONCRETE D/W 60 LIN. FT. STD. C&G W/ 6" CRUSHED BASE 64 SQ. FT. 3" BIT. PVMT. INCL. 6" CR. BASE 121 SQ. FT. 2" BIT. PVMT. INCL. 6" CR. BASE 1 L.S. EROSION CONTROL 1 L.S. TRAFFIC CONTROL
REMOVAL
709 SQ. FT. CONCRETE (ANY DEPTH) 362 SQ. FT. BITUMINOUS (ANY DEPTH) 60 LIN. FT. C&G 51 LIN. FT. CONCRETE SAWING 167 LIN. FT. BITUMINOUS SAWING





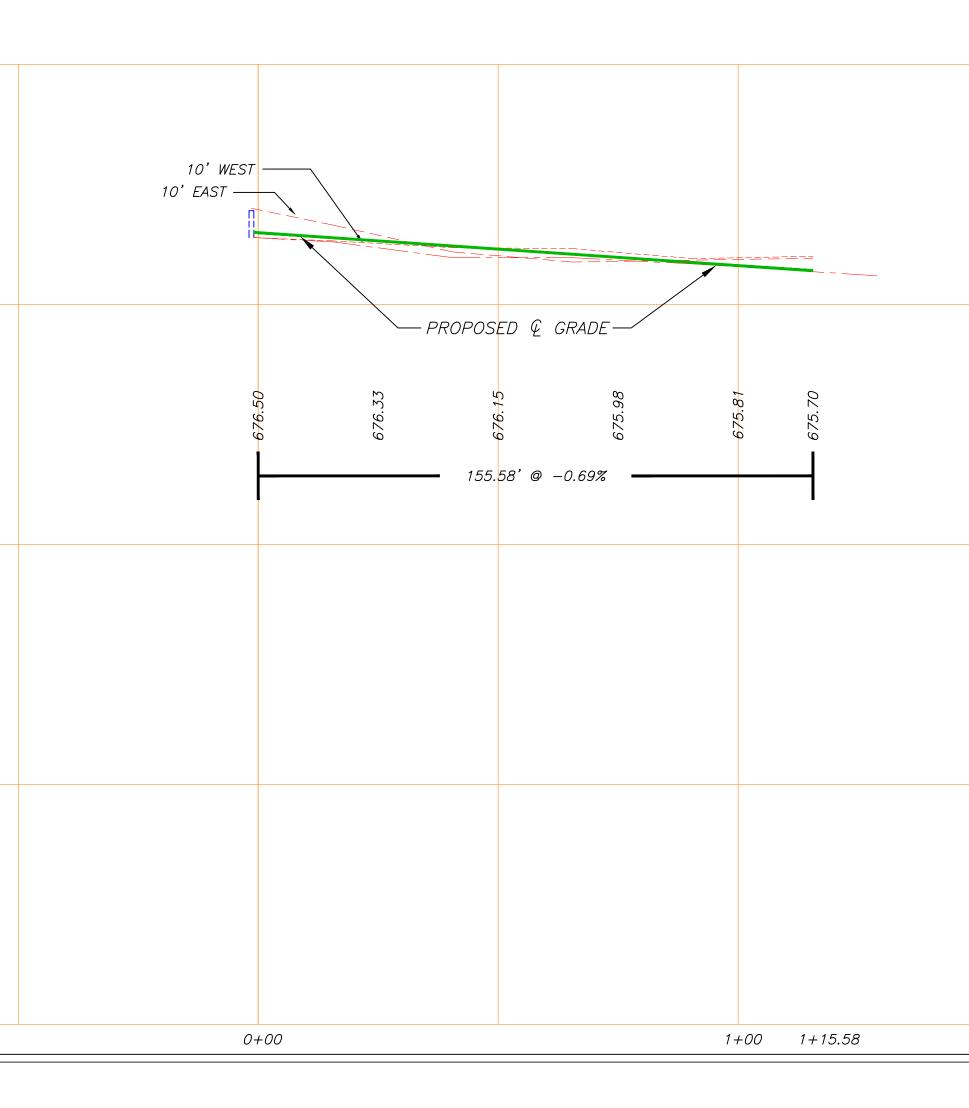
<u>NOTE</u> CONTRACTOR IS TO VERIFY LOCATION OF ALL UTILITIES

PRIOR TO ANY CONSTRUCTION

677

676

675



<u>QUANTITIES</u>

257 SQ. YD. 6" CONCRETE ALLEY PAVEMENT 264 SQ. FT. 7" CONCRETE ALLEY APPROACH 26 LIN. FT. STD. C&G W/ 6" CRUSHED BAS 28 SQ. FT. 3" BIT. PVMT. INCL. 6" CR. BAS 10 SQ. FT. BRICK PAVER REPLACEMENT 1 L.S. EROSION CONTROL 1 L.S. TRAFFIC CONTROL
REMOVAL
2600 SQ. FT. CONCRETE (ANY DEPTH) 26 LIN. FT. C&G 28 SQ. FT. BITUMINOUS (ANY DEPTH) 30 LIN. FT. BITUMINOUS SAWING

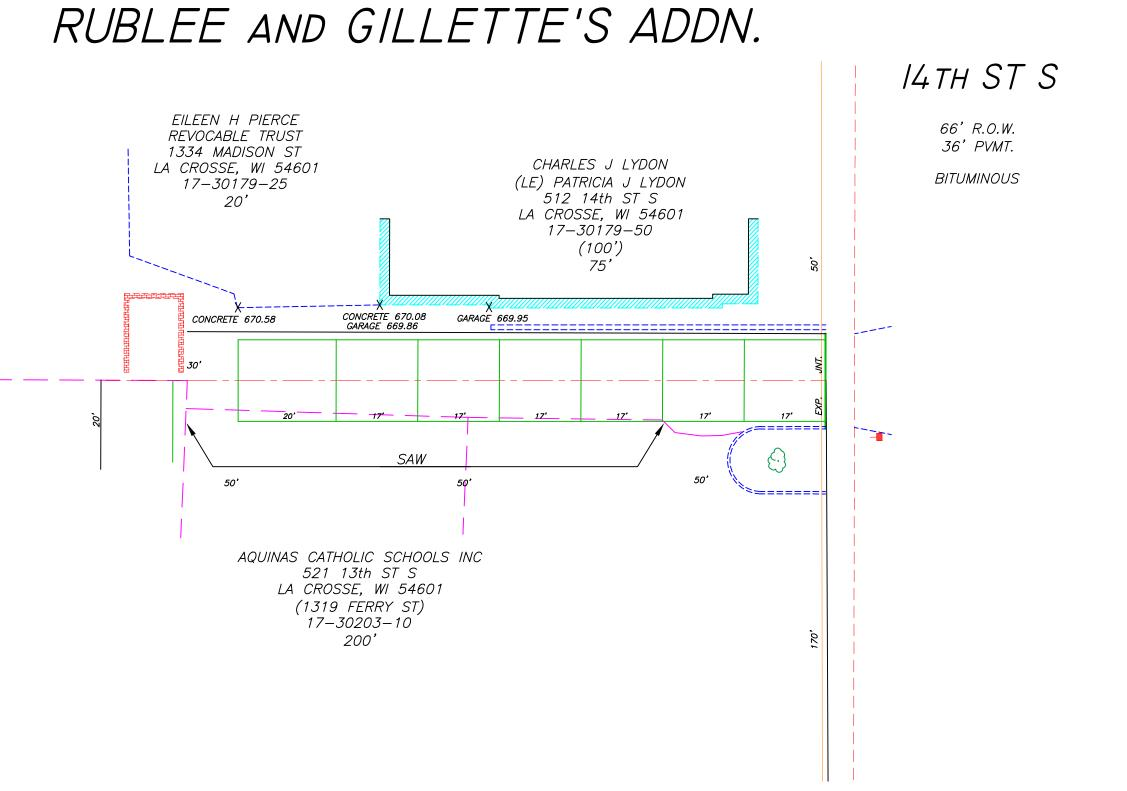
- Z

SCALE: 1"=20' H 1"= 2' V ELEVATIONS SHOWN ARE NAVD 88

PPROACH ISHED BASE " CR. BASE EMENT

27 SQ. FT. BRICK PAVER (SAVE FOR REPLACEMENT)

		T	<u>BE</u> DP NU	NCH JT OF	MARKS F HYDRANTS		
	6th ST					7.48	
	7th ST i	V &	VINE	ST	67	7.54	
							675
							674
							673
E	DF# 19-(002			DWG NAME:	south terminus-vine_	_6-7.dwg
	PROJECT lo.			2019	9 CONCRETE ALLE	Y PAVING	
L	OCATION				ITH TERMINUS TO M 6th ST N TO 7		
	RESOLUTION						
					ERING A Crosse		et '
		-				-	
FIEI BOO	Ж		VEYED WN		PRELIMINARY	BY SMD BFM	DATE 03/19 03/19
	IBER	CHE	CKED GNED	F	INAL	BFM SMD	04/19 04/19
PAC	SE	REVI	SIONS				
S	HEET NO. 3				TOTAL SHE	ETS 7	



EXIST. NORTH LINE-EXIST. SOUTH LINE EXIST. CENTERLINE-PROPOSED CENTERLINE 0+00

<u>NOTE</u> CONTRACTOR IS TO VERIFY LOCATION OF ALL UTILITIES PRIOR TO ANY CONSTRUCTION

670

SUBD. OF BLK. 2 RUBLEE AND OBER'S SUBD.

