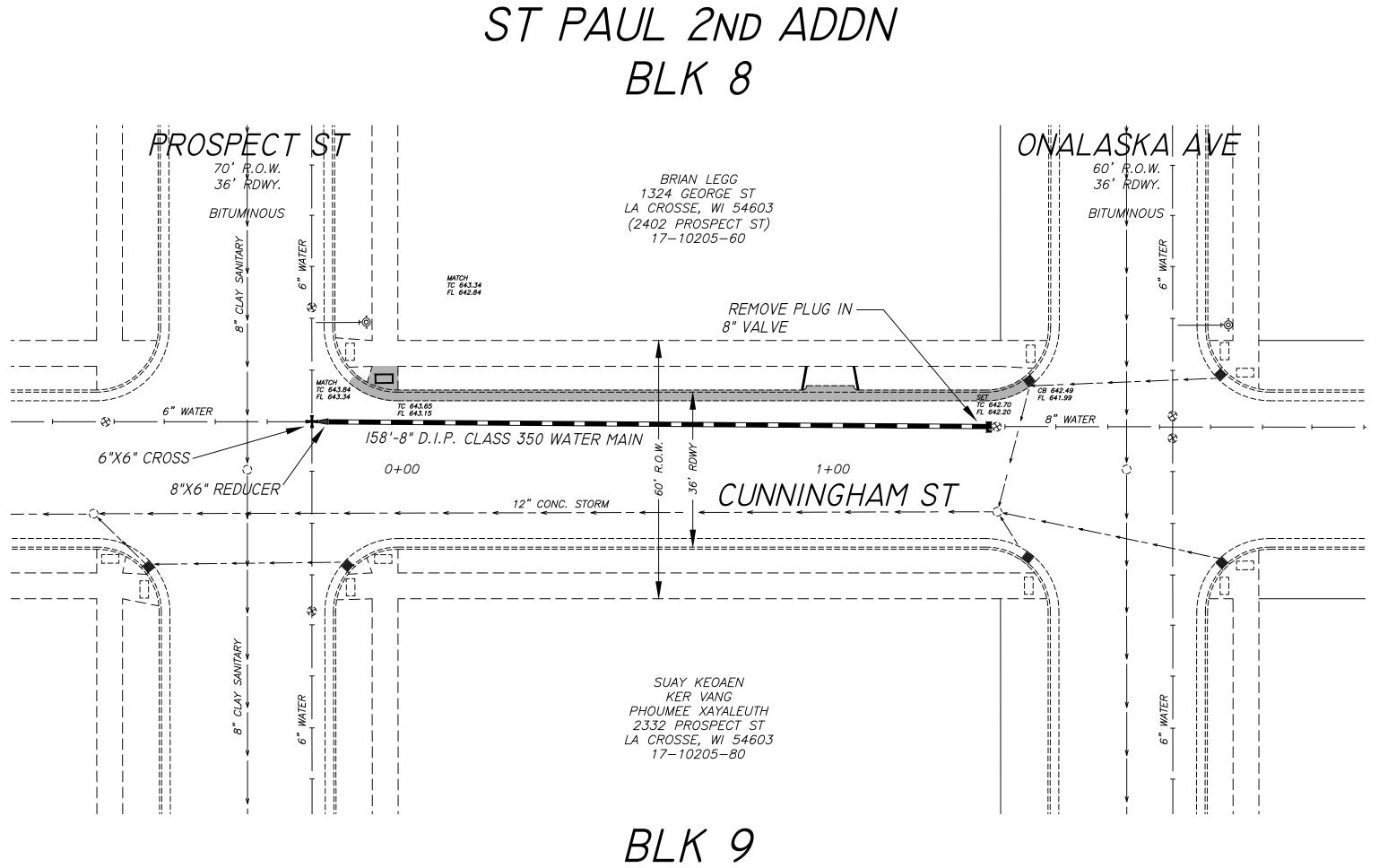
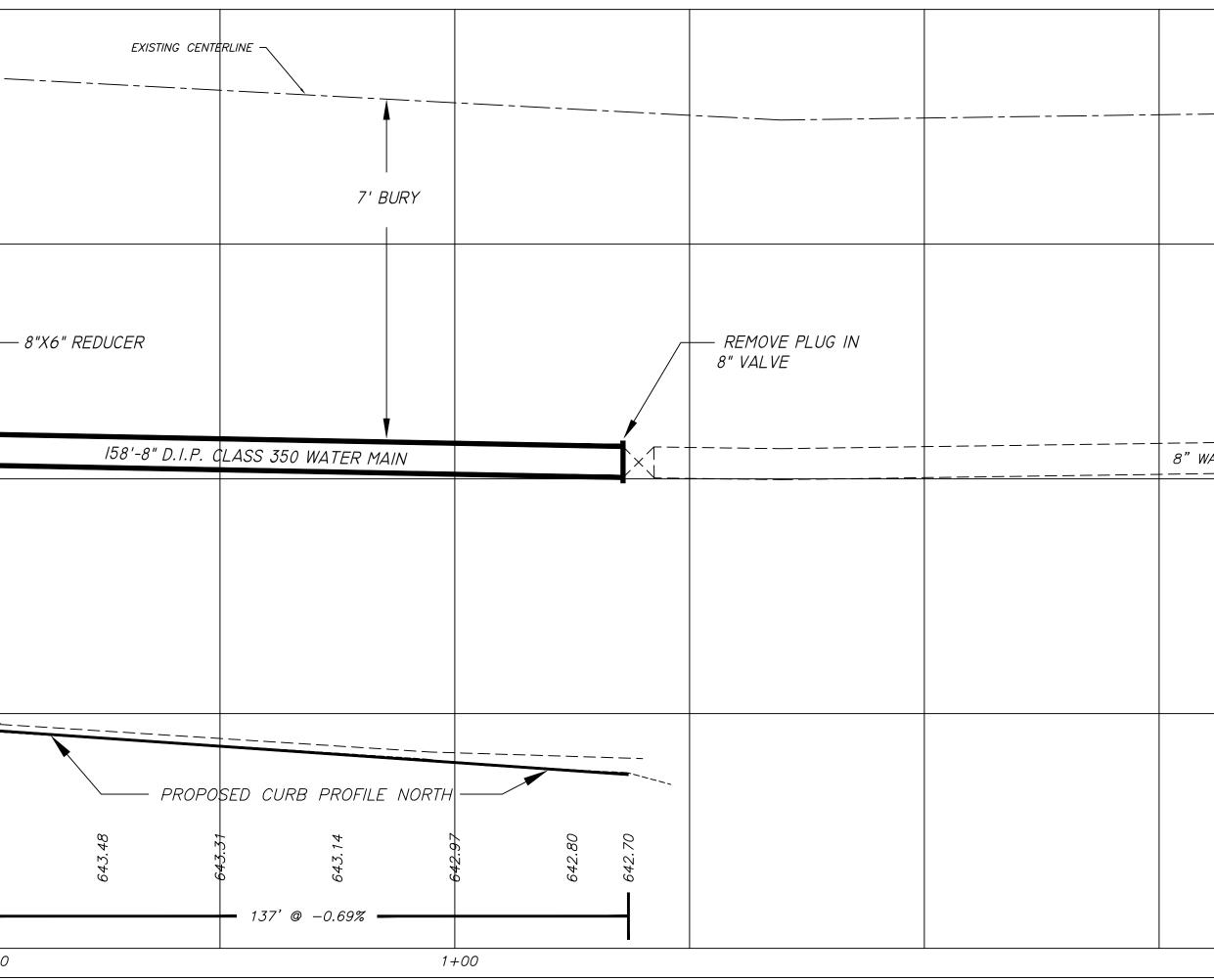
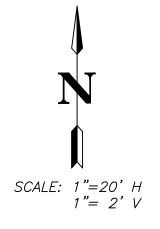
	<u>NOTE</u> CONTRACTOR IS TO VERIFY LOG PRIOR TO ANY CONSTRUCTION	CATION OF ALL UTILITIES
643		
642		
641		
640		
639		
638		
		6"X6" CROSS
637		
636		
0.75		
635		
		FRONT OF WALK
644	CURB PROFILE NORTH	, FRONT OF WALK EXISTING TOP OF CURB
647		
643		
642		
		0+00
		0+00







ELEVATIONS SHOWN ARE NAVD 88

	UTILITY QUANTITIES					
	<u>QUANTITIES</u>					
	160 L.F. STANDARD CURB & GUTTER INCL. 6" CR. BASE 66 SQ. FT. 6" CONCRETE DRIVEWAY 23 SQ. FT. 5" CONCRETE SIDEWALK 1 EA. DETECTABLE WARNING FIELD 158 L.F. 8" D.I.P. CLASS 350 CEMENT LINED WATER MAIN 1 EA. 6"X6" CROSS 1 EA. 8"X6" REDUCER					
REMOVALS						
	160 L.F. C&G 23 SQ. FT. CONCRETE					

	ESTABLISHED CUR	RB GRADE	<u>BENCHMARKS</u> TOP NUT OF HYDRANT	
	CUNNINGHAM ST & PROSPL CUNNINGHAM ST & ONALAS			
				643
				642
				641
				640
				639
				638
				637
				636
ER 				635
			EDF # 20-006 DWG NAME: cunningham_george-c	
			No. 2020 CURB & GUTTER WITH UTILITIES	
		644	LOCATION CUNNINGHAM STREET PROSPECT ST to ONALASKA AVE	
		RI	RESOLUTION DATE	
		643	ENGINEERING DEP	, T
		642	City of La Crosse, Wis.	
		FIELI BOO NUM	OOK SURVEYED YN DRAWN PRELIMINARY BFM FINAL BFM	DATE 10/2019 10/2019
		PAG	CHECKED DESIGNED	
			SHEET NO. TOTAL SHEETS	
			SHEET NO. TOTAL SHEETS	