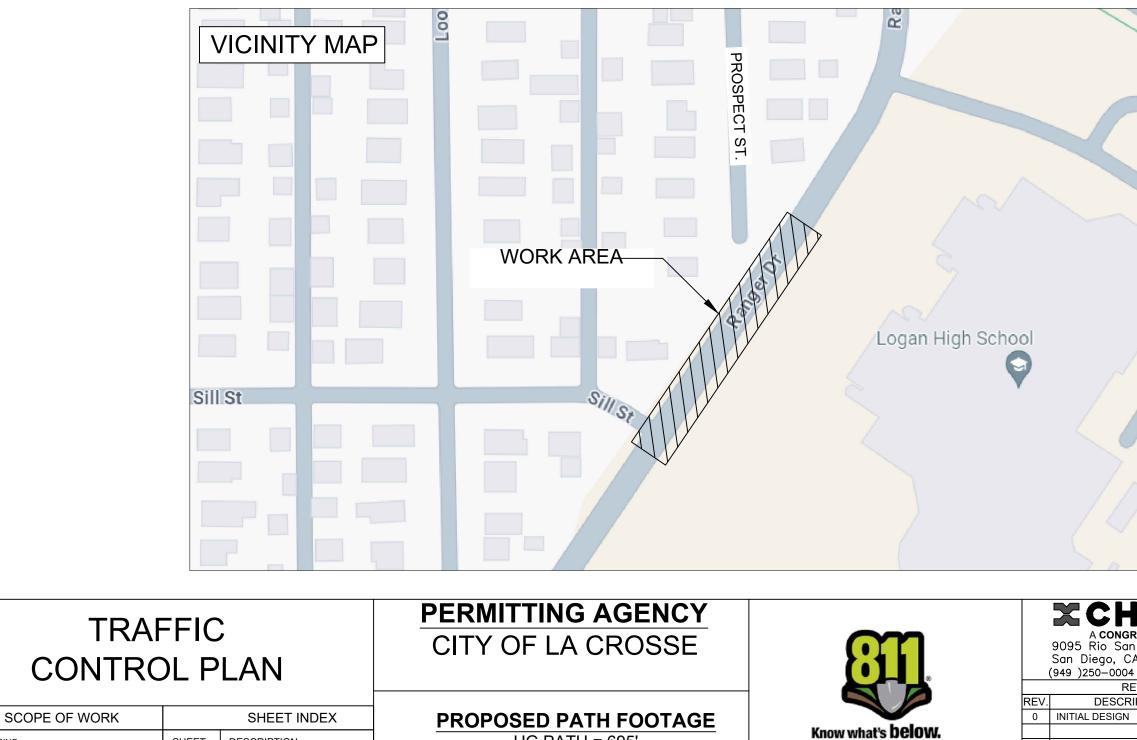
## BRIGHTSPEED LA CROSSE

1410 SILL ST. SILL ST. & RANGER DR. CITY OF LA CROSSE, WI



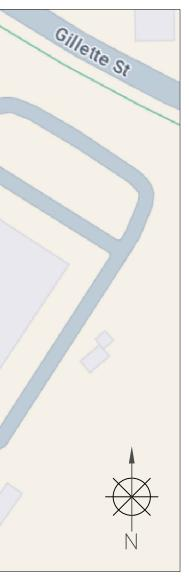
SHEET DESCRIPTION KEYMAP VICINITY MAP & SCOPE OF WORK TC-1 TO TC-1 TRAFFIC CONTROL PLAN

BORING

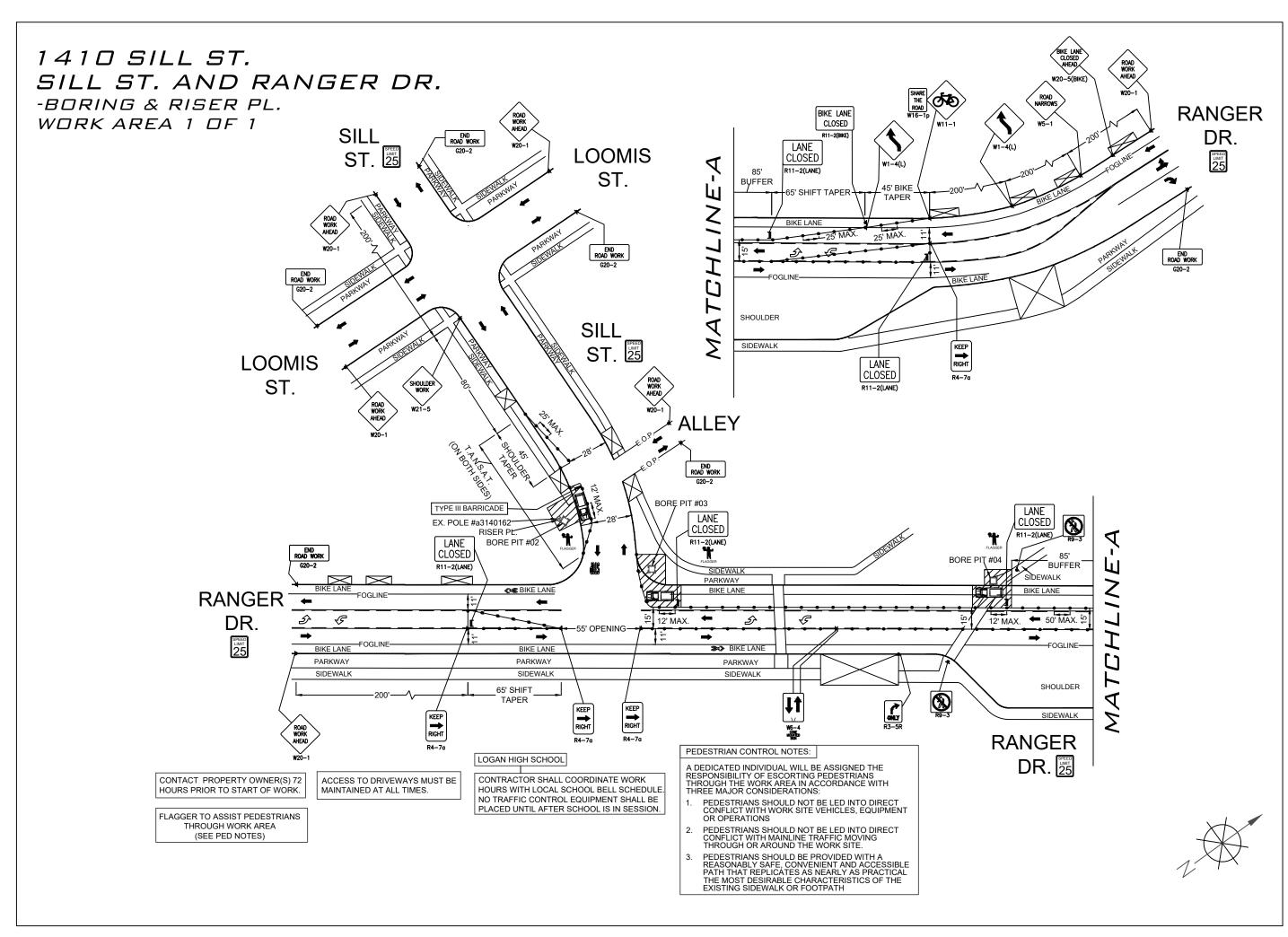
RISER PL.

UG PATH = 695'

Call before you dig.



RUEX°COMPANY n Diego Dr. Ste 165 A 92108-1694 4 /FAX (949)250-0006 EVISIONS			BRIGHTSPEED
RIPTION	BY H.S.	DATE 7/01/24	
	11.0.	1101724	LCRSWIXC
			КЕҮМАР
			N.T.S.



※ PORTABLE FLASHING BEACON (P.F.B.)				
🛏 TYPE III BARRICADE W/SIGN				
⊨ TYPE II BARRICADE W∕SIGN				
CHANNELIZING DEVICE				
TRAFFIC CONE WITH CLIP ON SIGN				
.■. TYPE I W/ SIGN				
- EXISTING SIGN				
S SIGNALIZED INTERSECTION				
555 FLASHING ARROW BOARD				
$\Upsilon$ HIGH LEVEL WARNING DEVICE (FLAGTREE)				
FLAGGER				
TANSAT TOW AWAY NO STOPPING ANY TIME				
EXISTING DRIVEWAY				
WORK ZONE (ACTIVITY AREA) LIMITS				
DIRECTION OF TRAFFIC (NOT PAVEMENT MARKING)				
CALL 811 BEFORE YOU DIG. WISCONSIN TOLL FREE				
800-242-8511				
BRIGHTSPEED				
PLANS PREPARED BY: <b>CHC</b> A CONGRUEX' COMPANY 9095 Rio San Diego Dr. Ste 165 San Diego, CA 92108–1694 (949) 250–0006 /FAX (949)250–0006				
REVISIONS   REV. DESCRIPTION BY DATE   0 INITIAL DESIGN H.S. 7/01/24				
BRIGHTSPEED CONFIDENTIAL AND PROPRIETARY LCRSWIXC				
CONFIDENTIAL AND PROPRIETARY				
CONFIDENTIAL AND PROPRIETARY				