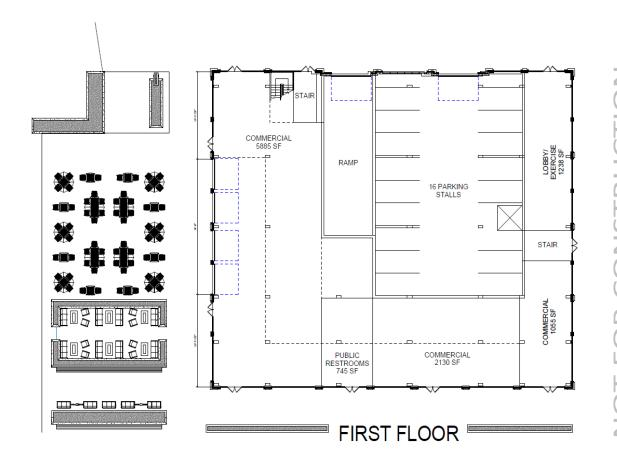
Site Plan





NOTE: In the image above the west lot line on the river side will be to the east of the city sidewalk/bike path.

All images are preliminary and conceptual only. Colors and slight deviations may occur.



knothe bruce

RIVER POINT DISTRICT

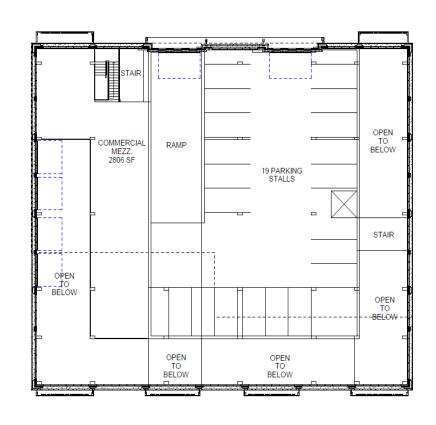
La Crosse, Wisconsin

A101
PROJECT NUMBER 2151

BUILDING 1 -FIRST FLOOR

PLAN

14



RECOND FLOOR

REVERSIDE NOT THE ROST THE RIVER POINT DISTRICT

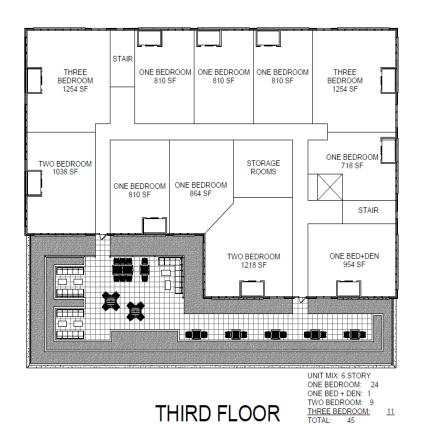
RIVERSIDE NOT LA Crosse, Wisconsin SHETTITLE

RIVERSIDE NOT LA CROSSE, WISCONSIN SHETTITLE

BUILDING 1 - SECOND FLOOR PLAN

A102
PROJECT NUMBER 2151

SECOND FLOOR



knothe • bruce

KEY PLAN

RIVER POINT DISTRICT

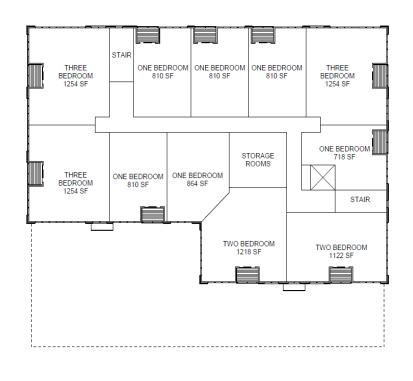
Riverside North La Crosse, Wisconsin SHEET TITLE

BUILDING 1 -

THIRD FLOOR

A103
PROJECT NUMBER 2151

PLAN



knothe • bruce

RIVER POINT DISTRICT

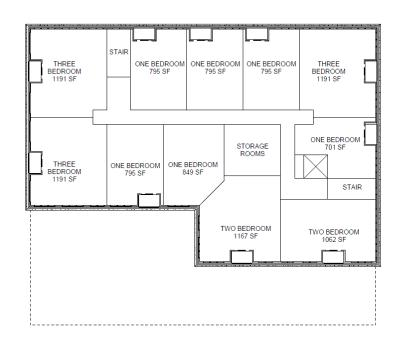
Riverside North

La Crosse, Wisconsin
SHEET TITLE

BUILDING 1 FOURTH-FIFTH

FLOOR PLAN

A104
PROJECT NUMBER 2151



SIXTH FLOOR