CITY OF LA CROSSE, WISCONSIN CITY PLAN COMMISSION REPORT March 1, 2021

⊘ AGENDA ITEM – 21-0144 (Andrea Trane)

Resolution authorizing the acquisition of property interests for a street opening and infrastructure improvements for the River Point District property and appropriation of funds.

ROUTING: F&P 3.4.2021

O BACKGROUND INFORMATION:

For the development of River Point District, among the land acquisition priorities is the street right of way needed to extend River Bend Drive, which would begin across Copeland from Three Rivers Plaza through the development to Causeway Blvd. This resolution is a necessary step toward acquisition for a new street into the River Point District property at Causeway Blvd.

Ø GENERAL LOCATION:

Within the River Point District development at the west end of Causeway Blvd.

© RECOMMENDATION OF OTHER BOARDS AND COMMISSIONS:

None

O CONSISTENCY WITH ADOPTED COMPREHENSIVE PLAN:

This acquisition is necessary to effectuate the implementation of this redevelopment area and High Intensity Retail Office or Housing future land use as indicated in the Comprehensive Plan.

⊘ PLANNING RECOMMENDATION:

Planning staff recommend approval.

CONVENTIONAL ABBREVIATIONS ACCESS RIGHTS LONG CHORD ACRES AHEAD RADIUS ALUMINUM ALUM. AND OTHERS ET AL CENTRAL ANGLE BACK BLOCK BLK TANGENT CENTERLINE C/L CSM CERTIFIED SURVEY MAP CONCRETE CONC COUNTY CO COUNTY TRUNK HIGHWAY DIST COR DOC DISTANCE CORNER DOCUMENT NUMBER EASE EASEMENT EXISTING ΕX GAS VALVE GV GN WATER GRID NORTH HE HIGHWAY EASEMENT IDENTIFICATION LAND CONTRACT MONUMENT MON NATIONAL GEODETIC SURVEY NGS NUMBER OUTLOT PAGE POINT OF TANGENCY PERMANENT LIMITED PLE EASEMENT POINT OF BEGINNING POINT OF CURVATURE POR POINT OF COMPOUND CURVE PCC POINT OF INTERSECTION PROPERTY LINE RECORDED AS (100') REEL / IMAGE REFERENCE LINE REMAINING RESTICTIVE DEVELOPMENT EASEMENT RDE RIGHT OF WAY SECTION SEPTIC VENT SEPV SQUARE FEET STATE TRUNK HIGHWAY STH STATION STA TELEPHONE PEDESTAL TEMPORARY LIMITED TLE Y= 136,409,850 EASEMENT X= 444.136.740 TRANSPORTATION PROJECT TPP UNITED STATES HIGHWAY USH VOLUMF NOTES: ALL NEW RIGHT-OF-WAY MONUMENTS WILL BE TYPE 2 MONUMENTS (TYPICALLY 3/4"X24" REBAR).

CURVE DATA

TEMPORARY LIMITED

(PERMANENT LIMITED OR

RESTRICTED DEVELOPMENT)

TRANSMISSION STRUCTURES

EASEMENT AREA

EASEMENT AREA

BUILDING

BRIDGE

LONG CHORD BEARING LCB DEGREE OF CURVE ∧ /DFLTA LENGTH OF CURVE DIRECTION AHEAD DA DIRECTION BACK DB

CONVENTIONAL **UTILITY SYMBOLS**

TELEPHONE OVERHEAD TRANSMISSION LINES ELECTRIC CABLE TELEVISION FIBER OPTIC SANITARY SEWER STORM SEWER

SECTION LINE OLIARTER LINE SIXTEENTH LINE NEW REFERENCE LINE NEW R/W LINE EXISTING R/W OR HE LINE PROPERTY LINE LOT, TIE & OTHER MINOR LINES SLOPE INTERCEPT ///////// CORPORATE LIMITS UNDERGROUND FACILITY (COMMUNICATIONS, ELECTRIC, ETC) NEW R/W (FEE OR HE)

TO BE REMOVED

CONVENTIONAL SYMBOLS

CORNER

ELECTRIC POLE

TELEPHONE POLE

PEDESTAL (LABEL TYPE)

(TV, TEL, ELEC, ETC.)










FOUND IRON PIN (1-INCH UNLESS NOTED)

GEODETIC SURVEY MONUMENT SIXTEENTH CORNER MONUMENT



000000000

AAAAAAAAA



NO ACCESS (BY STATUTORY AUTHORITY) ACCESS RESTRICTED (BY PREVIOUS

ACCESS RESTRICTED BY ACQUISITION

PROJECT OR CONTROL) NO ACCESS (NEW HIGHWAY)



PARALLEL OFFSETS

UTILITY NUMBER (40

STA. 100+00.00

WEST OF THE NORTHEAST CORNER OF

BEGIN RELOCATION ORDER

353.215 FEET SOUTH AND 1586.900 FEET SECTION 31, T17N, R7W.

POSITIONS SHOWN ON THIS PLAT ARE WISCONSIN COUNTY COORDINATE REFERENCE SYSTEM COORDINATES (WISCRS), LA CROSSE COUNTY, NAD 83, (2011) IN US SURVEY FEET. VALUES SHOWN ARE GRID COORDINATES, GRID BEARINGS, AND GRID DISTANCES. GRID DISTANCES MAY BE USED AS GROUND DISTANCES.

UNLESS OTHERWISE NOTED, AND WILL BE PLACED PRIOR TO THE COMPLETION OF THE PROJECT.

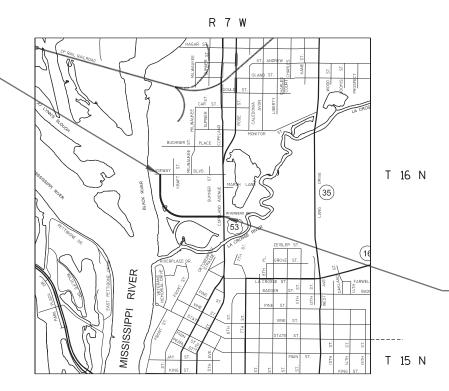
RIGHT-OF-WAY BOUNDARIES ARE DEFINED WITH COURSES OF THE PERIMETER OF THE HIGHWAY LANDS REFERENCED TO THE U.S. PUBLIC LAND SURVEY SYSTEM OR OTHER "SURVEYS OF RECORD".

DIMENSIONING FOR THE NEW RIGHT-OF-WAY IS MEASURED ALONG AND PERPENDICULAR TO THE NEW REFERENCE LINES.

FOR CURRENT ACCESS / DRIVEWAY INFORMATION, CONTACT THE CITY OF LA CROSSE.

PROPERTY LINES SHOWN ON THIS PLAT ARE DRAWN FROM DATA DERIVED FROM MAPS AND DOCUMENTS OF PUBLIC RECORD AND/OR EXISITING OCCUPATIONAL LINES, EXCLUDING RIGHT-OF-WAY LINES, THIS PLAT MAY NOT BE A TRUE REPRESENTATION OF EXISTING PROPERTY LINES, EXCLUDING RIGHT-OF-WAY, AND SHOULD NOT BE USED AS A SUBSTITUTE FOR AN ACCURATE FIELD SURVEY.

INFORMATION FOR THE BASIS OF EXISTING HIGHWAY RIGHT-OF-WAY POINTS OF REFERENCE AND ACCESS CONTROL ARE LISTED ON THE DETAIL SHEETS.




END RELOCATION ORDER STA. 127+00.00

Y= 135,177.690 X= 445,869.270

1080.795 FEET NORTH AND 41.851 FEET EAST OF THE EAST 1/4 CORNER OF SECTION 31. T16N. R7W.

LAYOUT 0.25 MI. SCALE

TOTAL NET LENGTH OF CENTERLINE = 0.511 MI.



REVISION DATE

PPROVED FOR THE CITY OF LA CROSSE (Signature)

R/W PROJECT NUMBER

STREET A

FEDERAL PROJECT NUMBER

LACRS 155715

CONSTRUCTION PROJECT NUMBER

PLAT OF RIGHT-OF-WAY REQUIRED FOR

CITY OF LACROSSE: STREET A

RIVER FRONT DEVELOPMENT

SHEET TOTAL NUMBER SHEETS

2

4.01

LA CROSSE COUNTY

PLOT BY : SEH

Ε

4