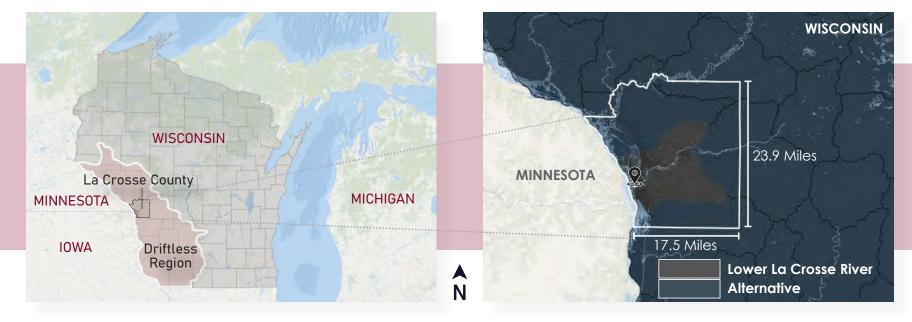
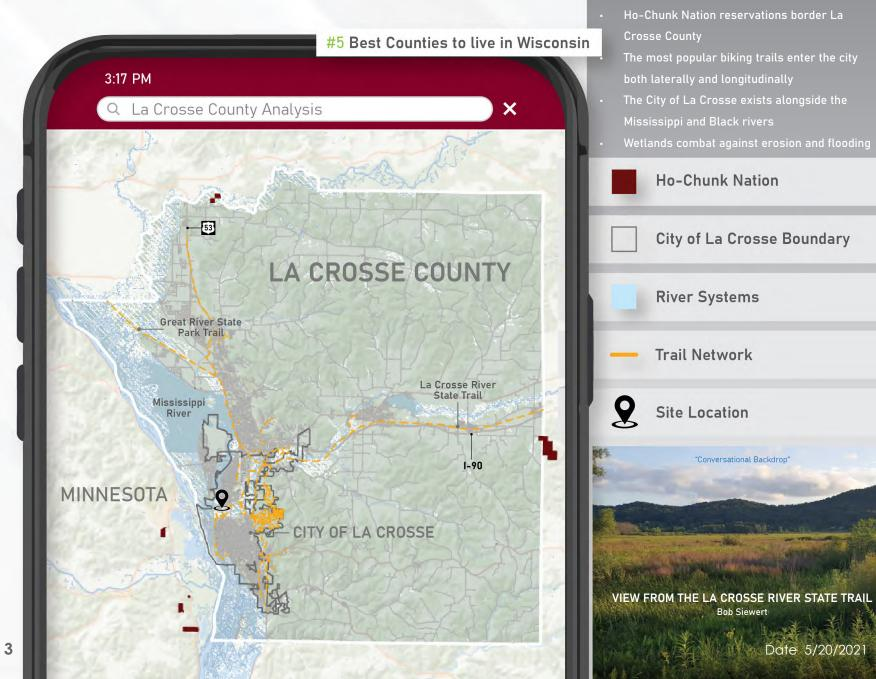
river\_point\_park

#### **LOCATION INFORMATION**



### **REGIONAL OVERVIEW**



# SITE PROXIMITY



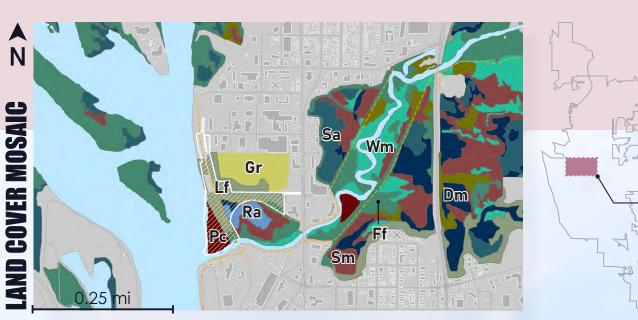
 $\langle \rangle$ 




# **PROJECT INFORMATION**



### **SITE ANALYSIS**





Grassland Lowland Forest Deep Marsh Perennial Rooted Floating Aquatics Shallow Marsh Perennial Populus Community Wet Meadow Floodplain Forests Submerged Aquatic Vegetation



260+ Fish Species 25% if species in North America 50+ Mammal Species Hosted in

Study Area

Upper Mississippi River

145+ Amphibians and Reptiles within the Upper Mississippi River



60% of North American Birds use the Mississippi River Basin

# **SITE ANALYSIS**





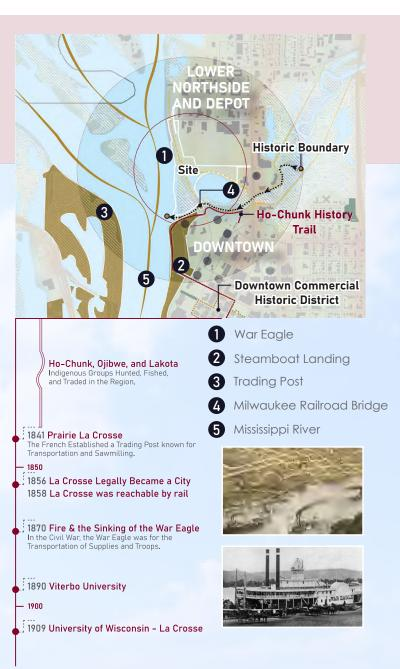
Industrial, Manufacturing, and Waste Shopping, Business, or Trading Residential Mass Assembly of People Social, Institutional, or Infrastructure Travel or Movement Leisure Primarily Goods, Storage, or Handling Gatherings at Fairs and Exhibitions Shopping

- Five or More Family Residential
- Instructional Activities Outside Classrooms (5)
- **Restaurant Activity** (6)



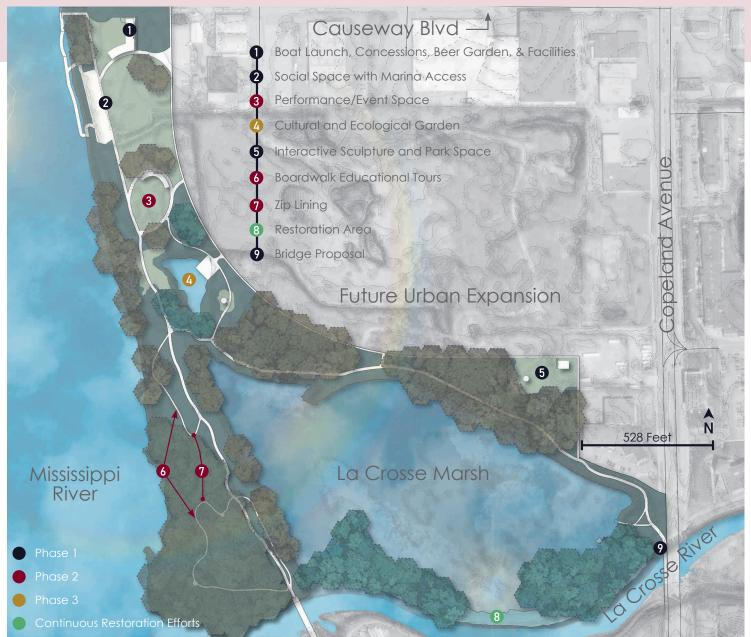
2

3

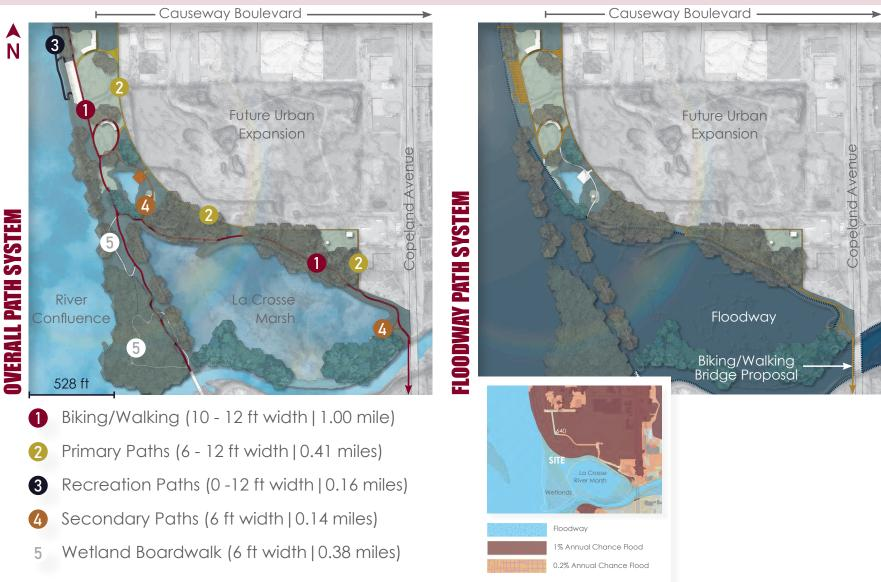


# river\_point vision

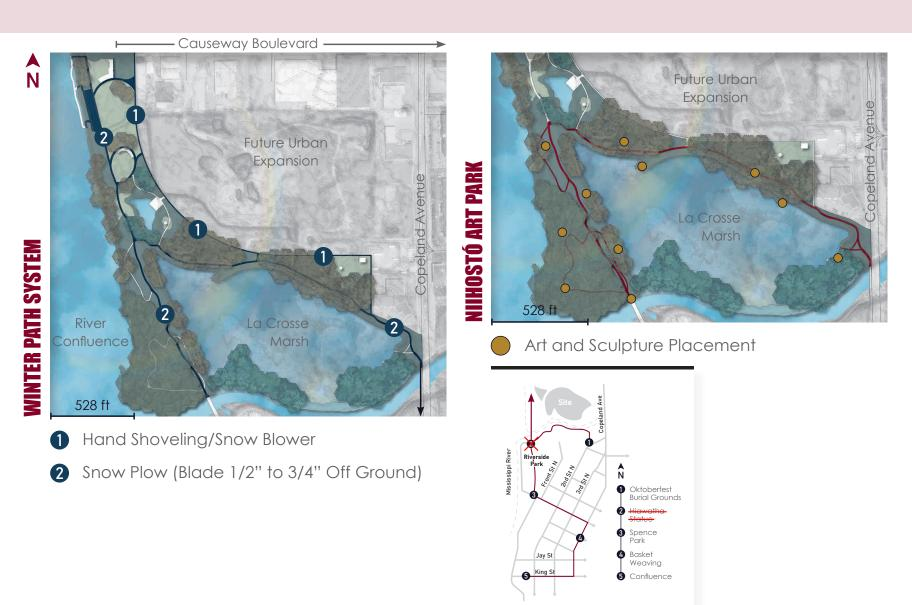
### **RIVER POINT PARK | MASTER PLAN**



# PATH SYSTEM



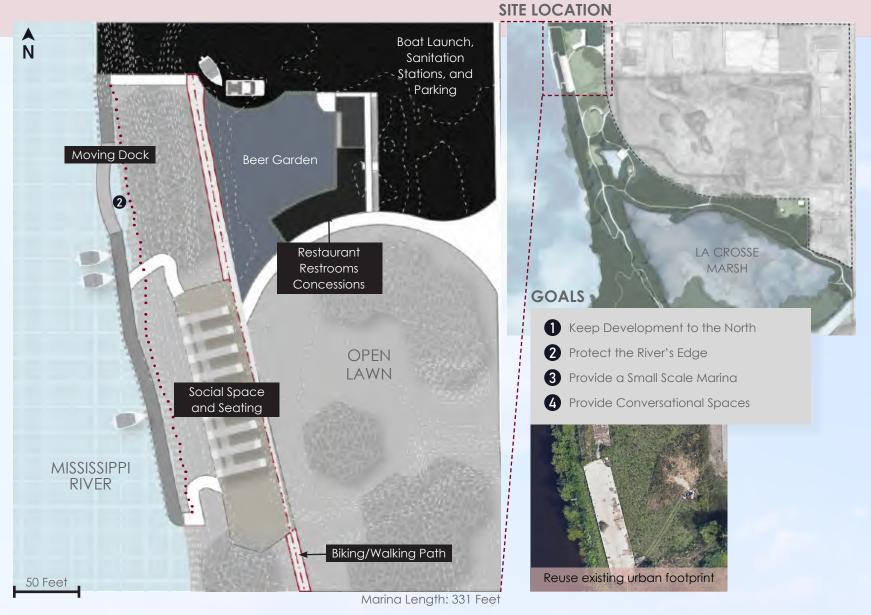
# PATH SYSTEM



# master\_plan features

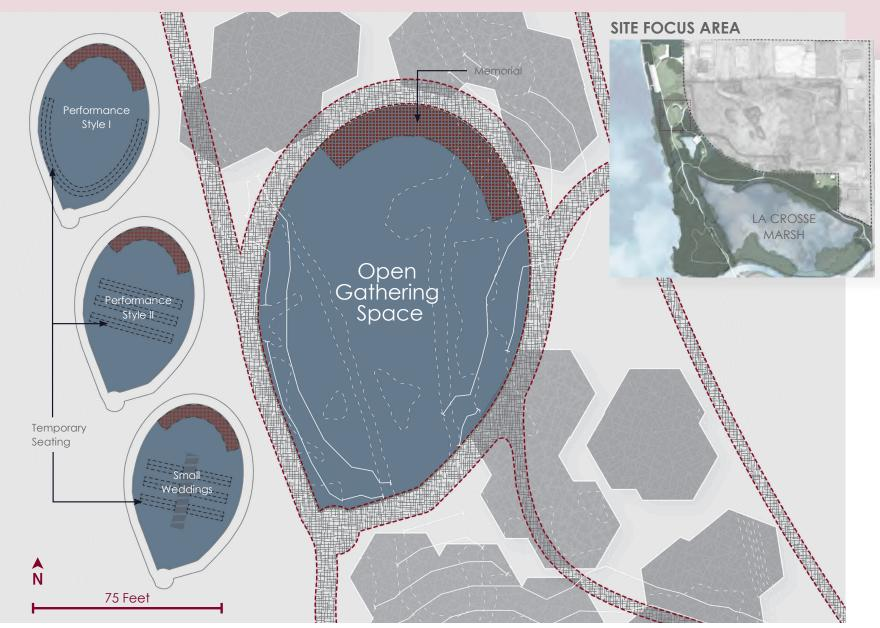
Date 5/20/2021

# **RIVER POINT PARK NORTH**

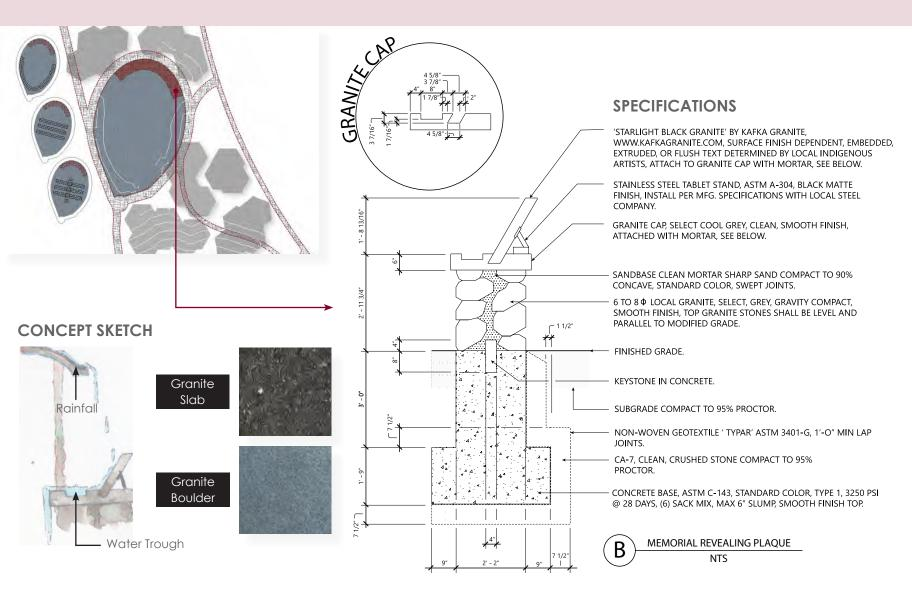


#### Date 5/20/2021

### **SITE FOCUS AREA L TEMPORARY SEATING**



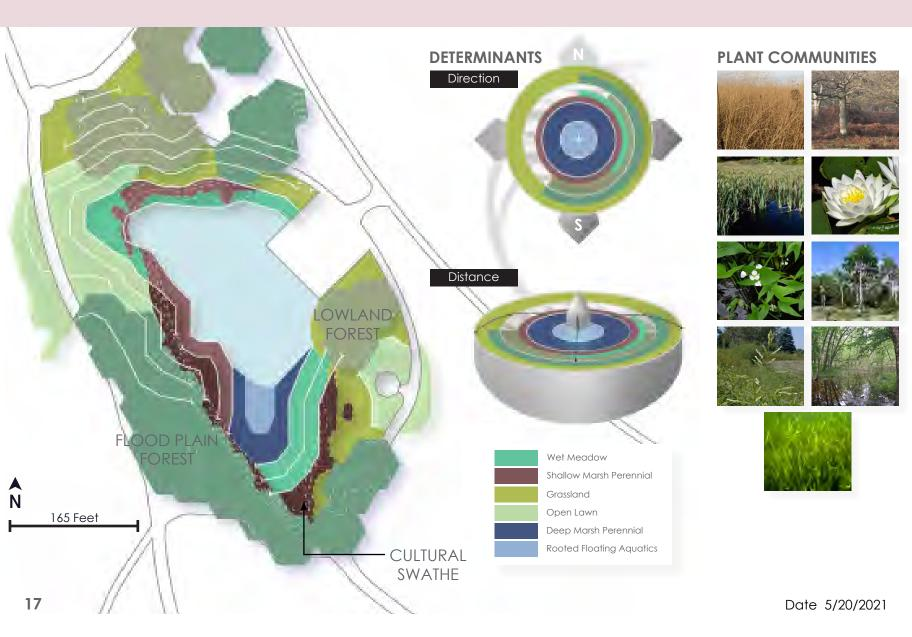
# SITE FOCUS AREA | MEMORIAL



# **SITE FOCUS AREA I DISCOVERY**



# **SITE FOCUS AREA I PLANTING**



# **SITE FOCUS AREA | PLANTING**

